
New Jersey Coastal Management Program Office of Coastal and Land Use Planning





The Program will fund the <u>development</u> and <u>implementation</u> of up to 5 regional resilience and adaptation action plans

- Regional scale
- Risk/Vulnerability
- Scenario-based planning
- Cost benefit analysis
- Plan development



Outreach & education

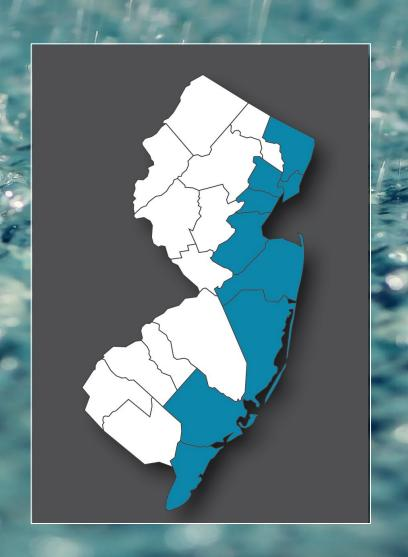
- Master plan amendments
- Ordinances
- Project design
- Feasibility
- And more...

How will you benefit?

- Assess vulnerability to coastal and riverine flooding
- Identify locally and regionally-significant assets
- Strategic and actionable mitigation
- Implementation
- Peer-to-peer sharing
- Head start on future funding opportunities
- Innovation

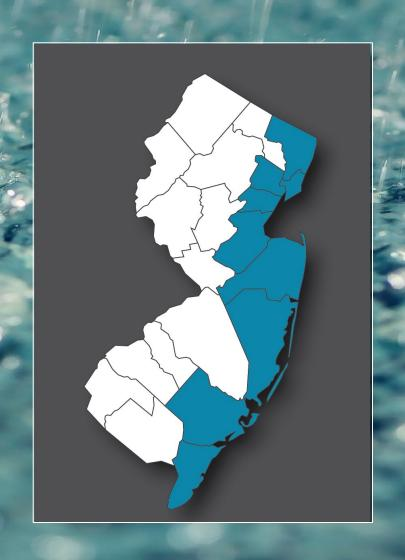
Who Qualifies?

- 9 HUD-identified MID counties
- Groups of 3+ municipalities in those counties with a shared boundary
- Utility authorities



Why Plan Regionally?

- Coastline
- Watershed
- Utilities/Infrastructure
- Resources
- Services







Thank you!

Michael Kolber New Jersey Coastal Management Program ResilientNJ@dep.nj.gov



NEW JERSEY DEPARTMENT OF ENVIRONMENTAL PROTECTION · OFFICE OF COASTAL AND LAND USE PLANNING